Full Length Research

# Climate Change Impacts and Agriculture: Empirical evidence from Zarafshan River Basin, Uzbekistan

# **Babakholov Sherzod**

PhD student, "International Agricultural Economics Chair", Tashkent State Agrarian University (TSAU), Tashkent, Uzbekistan

# Accepted 8<sup>th</sup> February, 2021.

Climate change is becoming one of most disruptive phenomena for the agriculture of Central Asian countries, particularly for the predominantly rural communities. Nonetheless, further consequences of climate changes are still remaining uncertain in the region. In this context, by aggregating both climatic and agricultural data we proposed to review the climate projections through agricultural transition and to analyze the impact of climate change (temperature and rainfall) on wheat yield for the first time in three regions of Uzbekistan, where irrigated agriculture has developed in Zarafshan River Basin. Empirical findings revealed that, annual temperature has positive influence on wheat yield in short run. However, wheat farmers may suffer in distant future from increased temperature on their production. The annual precipitation amount has positive relation with production. In terms of seasonality changes, increase in temperature was found to have significant negative impact in all seasons. While, precipitation has significant positive influence in all seasons except summer in the regions of Zarafshan River Basin.

Keywords: Climate change, agricultural transition, wheat yield, Zarafshan River Basin

# 1. INTRODUCTION

The intensity, frequency and patterns of climate events are changing rapidly around the world and consequences differ in different countries (Kurukulasuriya and Rosemthal, 2003; IPCC, 2014). In particular, agriculture is most vulnerable to climate changes in developing countries although their contribution is less to annual global carbon dioxide (Maskrey et al., 2007; Akhter Ali et al., 2017). The occurrence of these phenomena is not only related with nature but due to human activities, the level of greenhouse gas emissions reached its peak point and the world is not only suffering from increased warming but frequently experiencing the erratic rainfalls and other climatic events (Easterling et al. 2000; IPCC 2014). The consequences of such climatic shocks had already adverse impacts on agricultural production, food security and income stability of rural livelihood, (Lobell et al. 2008; World Bank, 2018).

countries are particularly Central Asian vulnerable to climate changes due to its heterogeneous geography, dry continental climate, agriculture-based rural economy and water scarcities (Lioubimtseva E, Henebry GM., 2009). The climate of the region has already been changing rapidly and exceeding than global average (Gupta et al., 2009; IPCC, 2014). Most of future climate projections indicate increase in temperature by 3-4 °C in Central Asia accompanied decrease in precipitation, water shortages and heat stresses during the vegetation period of agricultural crops (Bernauer and Siegfried, 2012). In turn, agricultural production may suffer greatly from seasonality changes and availability of

water sources for irrigation. Temperature and precipitation dynamics are key climate factors not only for rain fed areas, but availability of reliable irrigation water is becoming an additional important and related risk factor for irrigated areas as well. Changes in climate may increase these risks even further, while without adaptation, increased climate volatility may have a negative impact on agricultural production and livelihoods of rural communities in many parts of Central Asia (Mirzabaev 2013). The findings of some studies also indicating extremely increases in aridity across the region, especially in arid zones like Uzbekistan(Lioubimtseva E, Henebry GM 2009; IPCC, 2007 and Christopher, P. et al., 2015).

To The impact of climate change on agriculture and rural livelihood is studied broadly by numerous scientists in various cases around the world. Higher minima and maximum temperature increase accompanied decline in precipitation in the context of climate change was observed and it predicted to further increase with extreme consequences on agriculture for the late of 21<sup>th</sup> century in Central Asia (IPCC 2007; IFPRI 2009).Climate change with the weather shocks are widely considered to be one of the important sources of price volatility in developing economies (Ahmed et al. 2009). Increased price volatility for agricultural commodities has long been argued to exacerbate poverty levels, particularly in poor developing countries (von Braun et al. 2008; FAO 2008). Nelson et al. (2010) projected that climate change may have negative effects on the eradication of child malnutrition in Central Asia. While, Parry et al., (2007) assessed the biophysical impacts of climate change on crop production (wheat, maize, rice and soybean), where cereal yields were estimated to drop by between 2.5% -10% and 10%-30% under 2030 and 2050 scenarios. Furthermore, Sommer et al. (2013) found that climate simulations like temperature increase during the flowering period of irrigated wheat posed high risk for flower sterility and reductionsin total vield in the southern part of Central Asia.

Despite the existing literatures, most of previous studies explored the impacts of climate change based on integrated and agronomic approaches in the region. However, there is still limited studies conducted the impacts of climate change on agricultural production bv using econometric approaches in the case of Zarafshan River Basin, which is one of main supplier of agricultural products in Uzbekistan. Therefore, we proposed to review and analyze the impacts of changes in climate on total output of farms operating in the regions of Zarafshan River Basin. The contribution of this study to the existing literature is twofold. First, we discuss and review the climate projections through agricultural transition in study area. Secondly, by aggregating both climate and agricultural data we investigate the impacts of climate change on wheat production.

# 2. Climate change and Agricultural transition in Uzbekistan

The role of agriculture is vital in many developing countries in terms of food security, rural livelihood and employment. The contribution of agricultural sector to national GDP of Uzbekistan is 25.5%, and employs more than 33% of total labor force of the country (World Bank, 2019). Most importantly, more than 49% population of the country is living in rural areas and about 26% of them are directly associated with agricultural production (World Bank, 2019). Cotton and wheat are the main crops, while recent policies were mostly oriented to support fruits and vegetable growing subsectors in order to improve the export potential of agricultural sector (FAO, 2014).

Uzbekistan has forwarded gradual transition from planned to market-oriented economy through agricultural reformations, including specialization, farm restructuring, land ownership, market liberalization, efficiency production and supporting market infrastructure from the beginning of independence years (Pomfret, 2007; Spoor, 2007; Babakholov et al., 2018). The undertaken gradual reformations were mostly addressed to change property rights in agricultural sector so as to improve farm income through increasing the volume of agricultural production (Lerman, 2008; Kienzler et al., 2011). As shown in Figure 1, there is gradual positive growth on gross agricultural production in the country. In particular, there is rapid increase in wheat and vegetable production, while country has ensured its self-sufficiency in terms of agricultural production through the agricultural transition.

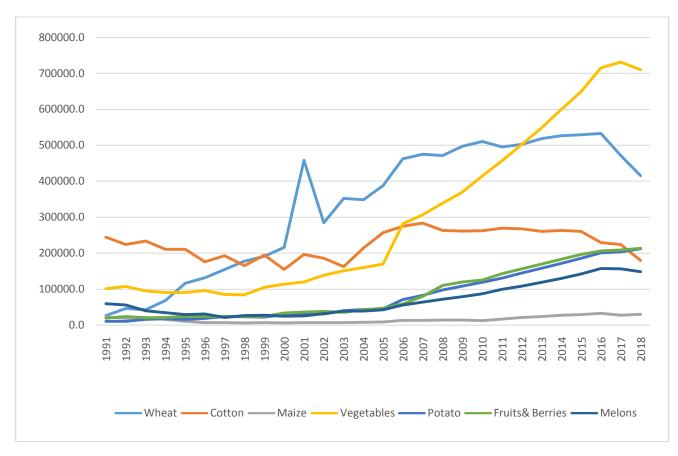
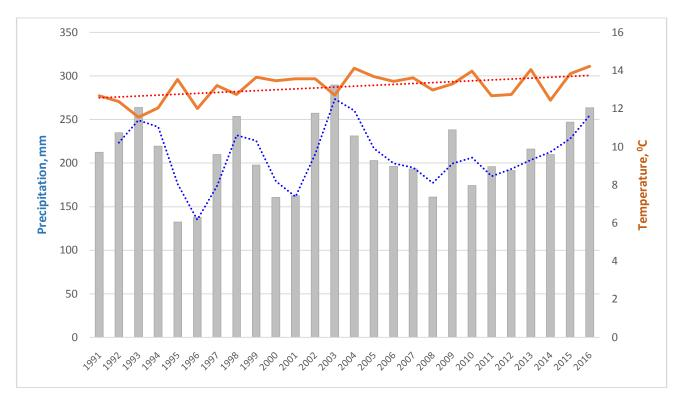


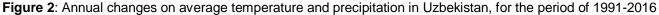
Figure 1: Dynamics of gross agricultural production for the period of 1991-2018 in Uzbekistan

Source: State Statistical Committee of the Republic of Uzbekistan, 2019

Uzbekistan includes into territory of Central Asia, where located in central part with arid and semiarid areas. Country characterized with dry continental climate which by high temperatures up to 50 °C during hot summers and cold winter temperatures by -350°C [World Bank, 2009; FAO, 2014]. Annual mean precipitation ranges between 95-1000 mm, while northwestern parts of the country receive less than 100 mm [IPCC, 2007; Mirzabaev 2013]. The average air temperature has already risen by 2.4 °C in Uzbekistan during the past period and this lead significant decrease on water flow from rives as well as increased demand for irrigation across the country (UNDP, 2008-2011; Sommer et al., 2013; Bobojonov et al., 2014). Irrational use of natural resources (land and water) during the Soviet Union time have caused several problems such reduction in water sources and land degradation with high level of land salinization by up to 50-60% in Uzbekistan (Bucknall et al., 2003; CAREC 2011). The consequences lead reductions of cropping areas in irrigated lands and caused higher rates of poverty in rural communities (World Bank, 2009). Along with these, changes in climate patterns (frequent droughts, erratic rainfalls) becoming additional

challenge to agricultural production and increasing the vulnerability of rural producers mainly located in semiarid and arid zones of the country. Due to recent frequency of climatic changes and increased water consumptions of upstream users, the role of irrigated agriculture is remaining vital in the future sustainability of the country (Franz et al., 2010). Reduced irrigation water availability for agricultural purposes may cause high level of welfare losses including reduced crop yields in Uzbekistan (Bobojonov et al., 2014). For example, droughts in 2000-2001, 2007-2008, 2010-2011 and 2018, damaged almost all types of agricultural crops and rain-fed farmers almost entirely lost their harvests (Mirzabaev, 2013).





**Source:** Author's own completion based on data from the gridded time-series (TS) Version 4.01 data of the Climatic Research Unit (CRU) https://crudata.uea.ac.uk/cru/data/hrg/

Figure2 represents the changes in dynamics of annual mean temperature and precipitation for the period of 1991-2016 in Uzbekistan. Accordingly, there were perceptible increases in mean annul temperature with more than 1 <sup>0</sup>C degree and slight changes on annual mean precipitation during the last three decades (since the independence years). Along with this, temperature increase is mainly occurring in spring and fall seasons accompanied by reduction in precipitation amount. The continuous trends of such events may pose additional threats to agricultural production, especially for the crops like wheat which productivity is mainly depends on seasonal weather variations.

In all, the sustainability and development of agricultural sector mainly relays on several factors acting at national and global scales. At local scale, the agricultural production mostly depends on endogenous factors such as the availability and condition of natural resources (soil and water) as well as socio-economic factors (production resources, infrastructure etc.). At global scale, the performance of agricultural sector under existing endowments can be affected by exogenous drivers, which cannot be managed locally such as market/policy changes and climate changes (Aleksandrova et al., 2015).

# 3. MATERIAL AND METHODS

#### 3.1 Study area

In this study, empirical analysis was implemented in the regions of Zarafshan River Basin. Zarafshan River Basin is one of origin place in Central Asia in terms of agricultural development and main source of potable water for the regions of Zarafshan valley (Khujanazarov et al., 2012). More than 8 million people or 1/4 part of the country's whole population are living in Zarafshan valley, while a water resource per capita is about 1050 cubic meters per year (Kulmatov et al., 2013, MWR, 2019). The Zarafshan river is formed in the territory of a neighboring country with Tajikistan and considerable part of the river basin is in the territory of Uzbekistan. The length of the Zarafshan river is 781 km and the drainage basin area is 143 000 km<sup>2</sup>in Uzbekistan site (UNDP Report, 2007). The map of the Zarafshan river basin in the territory of Uzbekistan is in Figure 3.

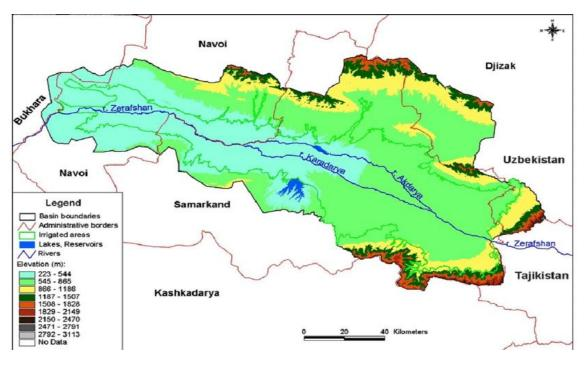


Figure 3: The map of Zarafshan River Basin.

**Source:** Adopted from the open sources of GIZ in Uzbekistan

The irrigated lands of the Zarafshan River Basin in the territory of Uzbekistan located mainly in two administrative provinces, which Samarkand region in upstream and Navoi region in downstream part. In addition, partially includes the territories of the Jizzakh and Kashkadarva provinces (Kulmatov et al., 2013). Among rivers in Central Asia, Zarafshan river is considered mostly affected due to irrational use of water sources, poor drainage network as well as intensified climate changes. Along with these, inefficient use and poor management of water sources for irrigation, poor drainage system and frequent droughts caused high level of land degradation and losses on agricultural output, particular regions located in downstream part of Zarafshan river basin (Khujanazarov et al., 2012).

#### 3.2 Data

In this study, panel data for the period of 2000-2018 on wheat production at regional level was utilized for an analysis. Secondary data for agricultural production was obtained from the yearly book of the State Statistical Committee of the Republic of Uzbekistan. Dataset formatted with single output and single input variables. Within our study the average yield of wheat at district levels were merged into single regional scale and created as dependent variable in the analysis. The average wheat yield was 3980 kg/ha and rated with minima 1568 kg/ha to maxima 5830 kg/ha in the regions of the basin. Climate variables, such daily data on temperature and precipitation for the regions of Zarafshan river basin was obtained from the national center of hydro-meteorological services. Additionally, monthly climate data (annual temperature and precipitation) was extracted at a spatial resolution of 0.5° from the gridded time-series (TS) Version 4.01 data of the Climatic Research Unit (CRU) for the yearly arowing seasons from 1991 to 2016 (https://crudata.uea.ac.uk/cru/data/hrg/). As utilized in previous literature (Lobell et al., 2011; Mirzabaev 2013), the accumulated mean annual temperature and precipitation treated as independent variables so as to analyze the impact of climate variations on average wheat vield in the regions of Zarafshan river basin. Additionally, the quadratic forms of the weather variables (annual mean temperature and precipitation) was incorporated into regressions so as to explore the impacts of climate trends for the long-term.

#### 3.3 Statistical model

Climate change impacts can be analyzed by several types of assessment methods, such agronomic models, integrated models and econometric models as well (Cline, 2007; Mendelsohn and Dinar, 2007). Each model has its pros and cons aspects based on their functions. Agronomic models are mainly suitable to capture the complex effects of climate changes, which simultaneously covers the biophysical environment, management practices and climate variation on crop yields (Jones et al., 2003). The advantages of crop simulation models were already proven in yield prediction analysis, but models treat the management practices as exogenous in assessments (Schonhart et al., 2011).

Integrated assessment models are also wellknown (Janssen et al., 2007; Delden et al., 2011). While this model is capable to capture the simultaneous combinations of bio-physical changes and adaptation behavior of various farming systems under the climate change scenarios even with restricted data availability (Thornton, 2006; Schonhart et al., 2011). The effects of weather variables in the context of climate change on crop yields can also be captured by statistical regression models (Cabas et al., 2007; You et al., 2009). Unlike crop models, econometric regression models could incorporate socio-economic institutional and factors upon biophysical variables (e.g. soils, temperature and precipitation, the length of the growing period).

In this study, we used panel regressions in order to estimate the impacts of climate changes on crop yields. The literature broadly distinguishes the two most common panel approaches Random effects (RE) and Fixed effects (FE) (Bell et al., 2015; Richard 2018). Following, Williams, (Deschenes and Greenstone, 2007) panel model provide more conservative estimates of changes in climate trends. A Hausman test was carried out so as to ensure the true model specification, while there was no correlation found out between region-specific effects and farm output. Accordingly, null hypothesis was rejected and fixed effects (FE) model was considered as most appropriate approach for an analysis (Greene, 2008; Bell et al., 2015). In addition, the estimation method could also provide the advantage of controlling unobserved time-invariant heterogeneity by year fixed effects in study area. We used following form of the fixed effect model:

Where,

- $Y_{it}$  is the wheat yield for the region i at time t;
- $\alpha_i$  is the fixes effect of the provinces;
- $\beta_i$  is the country fixed effects;
- $\varphi_i$  is the effect of weather;
- $\omega_{it}$  is the vector of weather variables;
- $\varepsilon_{it}$  is the error term.

Furthermore, Wooldridge test (Wooldridge, 2002) was carried out in order to test for autocorrelation in panel data series. Accordingly, null hypothesis was not rejected and concluded that, the data does not have first-order autocorrelation. Dependent variable was transformed into logarithmic form so as to make more price interpretations.

# 4. RESULTS AND DISCUSSIONS

Climate change is becoming widespread and challenging agricultural sector almost entire the world. Likewise, agricultural production is highly sensitive to climatic events in the countries of Central Asia due to dry-continental climate and water scarcities. Based on the findings of previous studies, the climate regimes have been changing rapidly even with more than global mean and predicted to further increase in the region, especially in arid zones like Uzbekistan. The consequences of climate trends caused high level of reductions in water flow from the rivers, which main sources forirrigation in the country. Moreover, the overall consequences of expected climatic threats may pose severe challenges to the resilience of Uzbek agricultural system, especially in terms of food security and economic well-being of rural producers. In this contexts, the impact of climate changes, such particular changes in weather variations on wheat yield was estimated in the regions of Zarafshan river basin. The detailed results of fixed effect model are given in table 1.

Variables	Coefficients	Standard errors	Confidence interval -95 %	
Temperature				
Winter	- 0.6179518**	0.2302173	-1.082549	- 0.1533545
Spring	- 0.5790169**	0.2253344	-1.03376	- 0.1242736
Summer	- 0.4996901**	0.2301543	9641602	- 0.03522
Fall	- 0.590514**	0.2312039	-1.057102	- 0.1239256
Precipitation				
Winter	0.0033848*	0.0018786	- 0.0004064	0.0071761
Spring	0.0051833**	0.0019278	0.0012928	0.0090739
Summer	0.0019808	0.0036002	- 0.0052848	0.0092464
Fall	0.0039289**	0.0018725	0.0001501	0.0077078
Annual mean temperature	4.905716***	1.344949	2.1915	7.619932
Annual mean precipitation	- 0.0029776	0.0024078	- 0.0078367	0.0018815
Temperature squared	- 0.0880179***	0.0273426	- 0.1431975	- 0.0328382
Precipitation squared	1.25E-07	2.01E-06	-3.93E-06	4.18E-06

Table 1: Detailed results of panel regressions. (Dependent variable: wheat yield in log form)

\*\*\* p<0.01, \*\* p<0.05, \* p<0.1, Prob > chi2 =0.0000

Number of observations =57, Number of panels = 3, Time periods= 19.

# **Source:** the author's calculations

As reported in results table, the calculated coefficient of R square was equal to 0.64, while indicating the model fits to dataset and statistical inferences could be reliable in order to offer valuable implications against future climate trends in study region. Accordingly, annual mean temperature had positive and significant influence on wheat yield in the regions of the basin. However, squared term coefficienct of the temperature was found negative and statistically significant, while farmers may suffer from increased temperature trends on their production in long-term. The coefficient of precipitation is positive for the crop yields respectively. In terms of seasonality, temperature variations had negative significant impacts, indicating an increase in temperature may have negative influence to crop yield. As Sommer et al., (2013) and Hazratkulova et al., (2012) studied, wheat production is very sensitive to temperature variations, such increase in warming could be beneficial to wheat growth during the winter but may pose high risk for flower sterility and reductions on total yield in spring, which is most important period for the flowering phase of irrigated wheat. Accordingly, precipitation had positive and significant effect on wheat yield in all seasons during the study period. However, it should be considered that the relationship between crop yields and weather variables are nonmonotonic, while excessive and erratic rainfalls may cause flooding and create favorable conditions for plant diseases (Mirzabaev, 2013; Sommer et al., 2013).

In all, the climate trends had overall positive

impacts on wheat yields from 2000 to 2018 years in the regions of Zarafshan river basin but agricultural production may suffer from negative impacts of climate trends in distant future. The results of this study is consistent with the findings of previous studies conducted in the case of Central Asian countries (Mirabaev 2013; Bobojonov et al., 2014).

# 5. CONCLUSIONS

This study reviewed the climate change trends through agricultural transition and analyzed the impact of weather variations on wheat yield in three administrative regions of Zarafshan river basin. Zarafshan river basin is one of origin place in Uzbekistanas ofmain supplier of gross agricultural products and agricultural development. Despite the favorable climate for agricultural purposes in the region, agricultural sector has been suffering due to frequent droughts and inefficient water use through the transition. Empirical analysis revealed that, annual temperature has positive influence on wheat yield in short run but wheat farmers may suffer in distant future from increased temperature on their production. The annual precipitation amount has positive relation with production. In terms of seasonality changes, increase in temperature was found to have significant negative impact in all seasons. While, precipitation has significant positive influence in all seasons except summer in the basin. Based on the findings this study,

we recommend for the implementation of further researches considering adaptation behavior of agricultural producers and improvement of water management in Zarafshan River Basin.

# ACKNOWLEDGMENTS

This research has been carried out as a part of my PhD study. I would like to express my appreciation to editor and anonymous reviewers for the insightful feedbacks and valuable suggestions.

# REFERENCES

1. Ahmed S.A. N. Diffenbaugh and Thomas W Hertel (2009). Climate volatility deepens poverty vulnerability in developing countries. Environmental research letters. IOP publishing Ltd. Volume 4.

2. Aleksandrova, M. (2015). Water scarcity under climate change: Impacts, vulnerability and risk reduction in the agricultural regions of Central Asia.

3. Ali, A., & Erenstein, O. (2017). Assessing farmer use of climate change adaptation practices and impacts on food security and poverty in Pakistan. *Climate Risk Management*, *16*, 183-194.

4. Babakholov Sh., Kim K.R., Lee S.H. (2018). "Agricultural Transition and Technical Efficiency: An Empirical Analysis of Wheat-Cultivating Farms in Samarkand Region, Uzbekistan" *Sustainability* 2018, 10, 3232; *MDPI - Academic Open Access Publishing.* www.mdpi.com/journal/sustainability

5. Bell, Andrew, and Kelvyn Jones (2015). "Explaining Fixed effects: Random effects modelling of time-series cross-sectional and panel data." *Political Science Research and Methods* 3(1): 133-153.

6. Bernauer T., Siegfried T. (2012): Climate change and international water conflict in Central Asia. Journal of Peace Research, 49(1): 227-239.

7. Bobojonov I. et al. (2014). "Impacts of climate change on farm income security in Central Asia: An integrated modelling approach" Agriculture, Ecosystems and Environment 188 (2014) 245–255.

8. Bucknall, J., Klytchnikova, I., Lampietti, J., Lundell, M., Scatasta, M., Thurman, M., (2003). Irrigation in Central Asia. Social, Economic and Environmental Considerations. The World Bank http://siteresources.worldbank.org/ECAEXT/Resources /publications/Irrigation-in-Central-Asia/Irrigation in Central Asia-Full Document-English.pdf

9. Cabas, J., Weersink, A., and Olale, E., (2010). Crop yield response to economic, site and climatic variables. Climatic Change, 101(3-4), 599-616. doi: 10.1007/s10584-009-9754-4.

10. CAREC, (2011). Gap Analysis on Adaptation to Climate Change in Central Asia. Priorities,

Recommendations, Practices. Regional Environmental Centre for CentralAsia, Almaty.

11. Centre of Hydro-meteorological Service, Cabinet of Ministers, 2018. Second National Communication of the Republic of Uzbekistan under the United Nations Framework Convention on Climate Change, Tashkent.

12. Christopher, P. O Reyer, Ilona M. Otto, Sophie Adams, Torsten Albrecht, FlorentBaarsch, MattiCartsburg, Dim Coumou, Alexnder Eden, Eva Ludi, Rachel Marcus, Matthias Mengel, Beatrice Mosello, Alexander Robinson, Carl-Friedrich Schleussner, Olivia Serdeczny, Judith Stagl (2015). Climate change impacts in Central Asia and their implications for development. Reg. Environ. Change 17:1639-1650.

13. Cline, W. R. (2007). Global warming and agriculture: impact estimates by country. Center for Global Development: Peterson Institute for International Economics. Washington, D.C

14. Delden, H., van Vliet, J., Rutledge, D.T., Kirkby, M.J., (2011). Comparison of scale and scaling issues in integrated land-use models for policy support. Agric. Ecosyst. Environ. 142, 18–28.

15. Deschenes, O. and M. Greenstone (2007). "The economic impacts of climate change: Evidence from agricultural output and random fluctuations in weather". *In: American economic review* 97 (1): 354-385.

16. Easterling DR, Meehl GA, Parmesan C, Changnon SA, Karl TR, Mearns LO (2000) Climate extremes: observations, modelling, and impacts. Science 289(5487): 2068-2074.

17. FAO Aquastat UZB (2014). Map of water sources and irrigation in Uzbekistan http://www.fao.org/nr/water/aquastat/countries\_regions /UZB/UZB-map\_detailed.pdf

18. FAO, FAOSTAT (2008). Food and agriculture organization of the United Nations. *Retrieved on*, 15.

19. Franz, J., I. Bobojonov, and O. Egamberdiev. 2010. Assessing the economic viability of organic cotton production in Uzbekistan: A first look. Journal of Sustainable Agriculture 34 [1]: 99- 119.

20. Greene, W. (2008). Functional forms for the negative binomial model for count data. *Economics Letters*, *99*(3), 585-590.

21. Gupta, R., K. Kienzler, C. Martius, A. Mirzabaev, T. Oweis, E. De Pauw, M. Qadir, K. Shideed, R. Sommer, R. Thomas, K. Sayre, C. Carli, A. Saparov, M. Bekenov, S. Sanginov, M. Nepesov, and R. Ikramov (2009). Research prospects: A vision for sustainably land management in Central Asia. ICARDA Central Asia and Caucasus Program. Sustainably agriculture in Central Asia and Caucasus Series No.1. CGIAR-PFU, Tashkent, Uzbekistan.

22. Hazratkulova S. et al., (2012). "Analysis of genotypic variation for normalized difference vegetation index and its relationship with grain yield in winter wheat under terminal heat stress". doi:10.1111/pbr.12003 *Plant Breeding* 127, 264–268.

23. IFPRI report, (2009). "Climate Change impact on agriculture and cost of adaptation" Washington, D.C.

24. IPCC (2014) Synthesis report. contribution of working groups i, ii and iii to the fifth assessment report of the intergovernmental panel on climate change. In: (Pachauri RK, Meyer, LA, et al. (ed)) IPCC, Geneva, Switzerland, 151pp.

25. IPCC et al. (2007). Climate change 2007: Impacts, adaptation and vulnerability. Contribution of WorkingGroup II to the Fourth Assessment Report of theIntergovernmental Panel on Climate Change. Cambridge, UK: Cambridge University Press.

26. Janssen, S., van Ittersum, M.K., (2007). Assessing farm innovations and responses to policies: a review of bio-economic farm models. Agric. Syst. 94,622–636.

27. Jones, J.W., Hoogenboom, G., Porter, C.H., Boote, K.J., Batchelor, W.D., Hunt, L.A., Wilkens, P.W., Singh, U., Gijsman, A.J., Ritchie, J.T., 2003. The DSSAT cropping system model. European Journal of Agronomy 18, 235–265.

28. Khujanazarov T., Ichikawa Y., Abdullaev I., Toderich K. (2012): Water quality monitoring and geospatial data base coupled with hydrological data of Zeravshan River Basin. *Journal of Arid Land Studies*, **22**(1): 199-202.

29. Kienzler K.M, et al. (2011). An agronomic, economic and behavioral analysis of application to cotton and wheat in post-Soviet Uzbekistan. Agricultural Systems, 411-418.

30. Kulmatov, R., Opp, C., Groll, M., &Kulmatova, D. (2013). Assessment of water quality of the transboundary Zarafshan River in the territory of Uzbekistan.

31. Kurukulasuriya P, Rosenthal S (2003) Climate change and agriculture. World Bank Environment Department Paper # 91, Washington, D.C.

32. Lerman, Z. (2008). Agricultural development in Uzbekistan: The effect of ongoing reforms. *The Hebrew University of Jerusalem Discussion Paper*, 7.

33. Lioubimtseva E, Henebry GM (2009), "Climate and Environmental change in arid Central Asia: impacts, vulnerability, and adaptations" *Journal of Arid Environment* 73:963-977.

34. Lobell DB, Burke MB, Tebaldi C, Mastrandrea MD, Falcon WP, Naylor RL (2008) Prioritizing climate change adaptation needs for food security in 2030. Science 319(5863): 607-610.

35. Lobell DB, Schlenker W, Costa-Roberts J (2011) Climate trends and global crop production since 1980. Science 333(6042): 616-620.

36. Maskrey, A., Buescher, G., Peduzzi, P., &Schaerpf, C. (2007). Disaster risk reduction: 2007 global review. *Consultation edition. Prepared for the global platform for disaster risk reduction first session, Geneva, Switzerland*, 5-7.

37. Mendelsohn, R. and Seo, N, (2007). Changing Farm Types and Irrigation as an Adaptation to Climate

Change in Latin American Agriculture, Policy Research Working Paper 4161, World Bank.

38. Mirzabaev, A., (2013). Impact of weather variability and climate change on agricultural revenues in Central Asia. Quart. J. Int. Agric. 3, 179–194.

39. MWR (2019), Ministry of Water Resources of the Republic of Uzbekistan, Tashkent, Uzbekistan.

40. Nelson, R., Kokic, P., Crimp, S., Martin, P., Meinke, H., Howden, S. M., ... &Nidumolu, U. (2010). The vulnerability of Australian rural communities to climate variability and change: Part II—Integrating impacts with adaptive capacity. *Environmental Science & Policy*, *13*(1), 18-27.

41. Parry, M., Canziani, O., Palutikof, J., van der Linden, P. and C. Hanson (eds.), (2007). Climate Change 2007: Impacts, Adaptation and Vulnerability, Contribution of Working Group II to the Fourth Assessment Report of the Intergovernmental Panel on Climate Change. Cambridge, UK: Cambridge University Press.

42. Pomfret, R., (2007). Distortions to Agricultural Incentives in Tajikistan, Turkmenistan and Uzbekistan. Agricultural Distortions Working Paper. World Bank, Washing-ton, DC, pp. 52.

43. Schönhart, M., Schauppenlehner, T., Schmid, E., Muhar, A., 2011. Integration of bio-physical and economic models to analyze management intensity and landscape structure effects at farm and landscape level. Agric. Syst. 104,122–134.

44. SCRUz, (2019). The State Committee of the Republic of Uzbekistan on Statistics.

45. Sommer, R., Glazirina, M., Yuldashev, T., Otarov, A., Ibraeva, M., Martynova, L., Bekenov, M., Kholov, B., Ibragimov, N., Kobilov, R., Karaev, S., Sultonov, M., Khasanova, F., Esanbekov, M., Mavlyanov, D., Isaev, S., Abdurahimov, S., Ikramov, R., Shezdyukova, L., de Pauw, E., (2013). Impact of climate change on wheat pro-ductivity in Central Asia. Agric. Ecosyst. Environ. 178, 78–99.

46. Spoor, M., (2007). Ten Propositions on Rural Poverty and Agrarian Transition in Central Asia IBEI Working Papers. Barcelona Institute of International Studies, Barcelona.

47. Thornton, P.K., (2006). Ex ante impact assessment and seasonal climate forecasts: status and issues. Clim. Res. 33, 55–65.

48. UNDP Report, "Technical Report on the Zarafshan River Basin," UNDP, Tashkent, 2007.

49. United Nations Environmental Programme (UNEP). Environment and Security in the Amu Darya Basin, report prepared on behalf of the partner organizations of the Environment and Security Initiative, 2011.

50. Von Braun, J. (2008). Food and financial crises: Implications for agriculture and the poor (Vol. 20). Intl Food Policy Res Inst.

51. Williams, R., Allison, P. D., & Moral-Benito, E.

(2018). Linear dynamic panel-data estimation using maximum likelihood and structural equation modeling. *The Stata Journal*, *18*(2), 293-326.

52. Wooldridge J. (2002). "Econometric analysis of cross section and panel data" MIT Press, Cambridge, MA.

53. World Bank, (2009). Adapting to Climate Change in Europe and Central Asia. World Bank, Washington, DC.

54. World Bank, (2018 and 2019). World Development Indicators. The World Bank, Washington D.C, USA 55. You, L., Rosegrant, M. W., Wood, S., & Sun, D. (2009). Impact of growing season temperature on wheat productivity in China. Agricultural and Forest Meteorology, 149(6–7), 1009-1014. doi: http://dx.doi.org/10.1016/j.agrformet.2008.12.004.